10.9 ADMINISTRATIVE REVIEW OF ALCOHOL FREE ZONES POLICY AND RE-ESTABLISHMENT OF ALCOHOL FREE ZONES - ATTACHMENTS

Attachment Titles:

- 1. Alcohol Free Zones Policy SVC-HB-PO-080-01 Adopted by Council 30 July 2020
- 2. DRAFT UPDATED Alcohol Free Zones Policy SVC-HB-PO-080-02

Attachment 1 - 2024.06.12 ECM_3047215_v7_Alcohol Free Zones Policy - SVC-HB-PO-080-01 - Adopted by Council 30 July 2020 Res No OPS17 20



Policy Title	Alcohol Free Zones		
Policy Category	Public		
Number & Version	SVC-HB-PO-080-01		
Policy Owner	Growth and Activation		
Approval by	Council – 30/07/2020		
Effective date	11 August 2020		
Date for review	September 2021		

1. STRATEGIC PURPOSE

To identify the location and duration of alcohol free zones and alcohol prohibited Areas within the Snowy Valley's Council (Council).

2. POLICY STATEMENT

Alcohol Free Zones and Section 632A Prohibited Areas help deter inappropriate behaviour by drinkers in specified areas. Establishment of the zones and designated areas with proper signage allows Police and authorised Council Officers to initiate enforcement action as required.

3. DEFINITIONS

Alcohol Free Zone (AFZ) - alcohol may not be consumed by any person within the specified area.

Alcohol Prohibited Areas - under section 632A, Local Government Act 1993, alcohol may not be consumed by any person within the specified area.

Page 1 of 9

4. CONTENT

Alcohol Free Zones and Alcohol Prohibited Areas will apply in the following locations for the period 1 July, 2020 to 01 July, 2024.

Specified areas in Adelong, Batlow, Tumut and Tumbarumba.as detailed below

4.1 Adelong

- Tumut Street, between Wyndham Street and Travers Street; and Campbell Street between Tumut Street and Lockhart Street.
- Victoria Hill Road, near the Caravan Park, to include the public car park.

With the exclusion of the Section in front of the Adelong Hotel at specified times when alcohol is provided with meals in a dining environment.

4.2 Batlow

- Weemala Lookout (all of the Lookout area from the junction of the access road and carpark).
- Batlow Central Town area including the following roads Batlow Road from Pioneer Street to Selwyn Street inclusive, Selwyn Street from Batlow Road to Pioneer Street, and Pioneer Street from Batlow Road to New Hospital Access.

4.3 Tumut

- Tumut CBD Wynyard Street between Fitzroy and Capper Streets.
- Russell Street between Richmond and Merivale Streets.

<u>Note</u>: Does not apply to the section in front of the Woolpack and Star Hotels at specified times when alcohol is provided with meals in a dining environment.

- Elm Drive from the racing stables to the Tumut Racecourse parking area and boat launch inclusive.
- Kell's Lane at the Little River Bridge. This area is no longer a car park or access.

Alcohol Prohibition Zone

- Skate Park, Pump Track, Basketball Court and children's playground and associated car parks adjacent Fitzroy Street.
- Public land adjoining Little River Bridge.

Alcohol Free Zones will be re-declared for continuity in the existing locations as detailed below and apply in the following locations within Tumbarumba for the period 1 July 2020 until 1 July 2024 upon adoption of this policy and in replacement of resolution of Council M237/18.

Page 2 of 9

4.4 Tumbarumba

 The area bounded by The Parade and Winton Street between Selwyn and Bridge Street and Winton Street between Bridge and Fleet Street Tumbarumba.

<u>Note:</u> Excludes a 2 metres x 20 metres of The Parade footpath along the façade of the Union Hotel.

4 ASSOCIATED LEGISLATION

Local Government Act 1993 Section

Local Government Act 1993 Section 632A

Local Government Act 1993 Part 4 Sections 642-648

5 ASSOCIATED COUNCIL DOCUMENTS

Nil

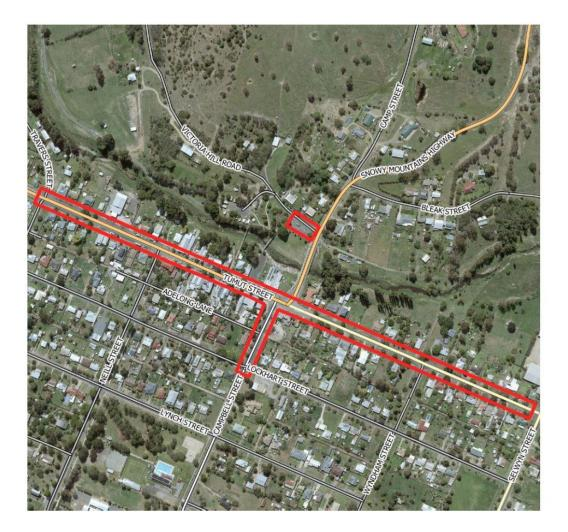
6 HISTORY

Date	Action	Name	Policy Number	Resolution Date	Resolution Number
	Superseded	Alcohol Free Zones Policy (Former Tumut Policy)	Reg.01 v1.6		
23/08/2018	Superceded	Declaration of Alcohol Free Zones - Tumbarumba		23/08/2018	M236/18
30/04/2020	For Public Exhibition	Alcohol Free Zones Policy	SVC-HB- PO-080-01	30/04/2020	OPS4/20
30/07/2020	Adopted by Council	Alcohol Free Zones Policy	SVC-HB- PO-080-01	30/07/2020	OPS17/20

SVC-HB-PO-080-01 Alcohol Free Zones Policy Page 3 of 9

Adelong

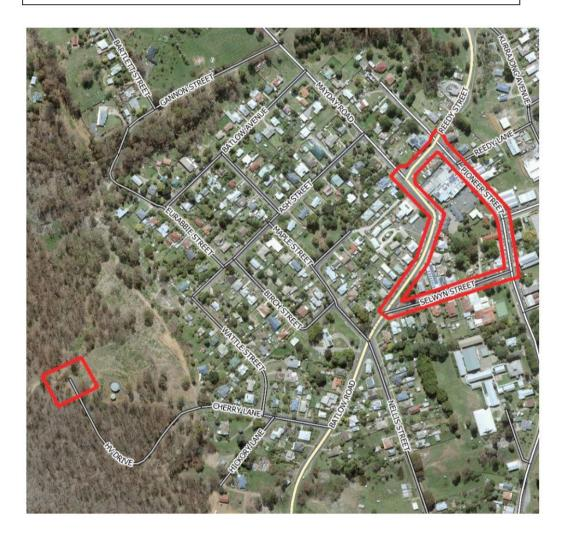
- Tumut Street, between Wyndham Street and Travers Street and Campbell Street between Tumut Street and Lockhart Street.
- Victoria Hill Road, near the Caravan Park, to include the public car park.



SVC-HB-PO-080-01 Alcohol Free Zones Policy Page 4 of 9

Batlow

- Weemala Lookout (all of the Lookout area from the junction of the access road and carpark).
 Batlow Central Town area including the following roads Batlow Road from Pioneer Street
- to Selwyn Street inclusive, Selwyn Street from Batlow Road to Pioneer Street, and Pioneer Street from Batlow Road to New Hospital Access.



SVC-HB-PO-080-01 Alcohol Free Zones Policy Page 5 of 9

Tumut

Tumut CBD main streets - Wynyard Street between Fitzroy and Capper Streets.
 Russell Street between Richmond and Merivale Streets



SVC-HB-PO-080-01 Alcohol Free Zones Policy Page 6 of 9

Tumut

Elm Drive from the racing stables to the Racecourse parking area and boat launch inclusive



SVC-HB-PO-080-01 Alcohol Free Zones Policy Page 7 of 9

Tumut

Alcohol and behaviour prohibition zone - section 632

Car Park, Skate Park, Pump Track, Basketball court and children's play area of Bull
Paddock adjacent Fitzroy Street.



SVC-HB-PO-080-01 Alcohol Free Zones Policy Page 8 of 9

Appendix 6 – Tumbarumba

Alcohol Free Zone

The Parade and Winton Street between Selwyn and Bridge Street and Winton Street between Bridge and Fleet Street Tumbarumba. <u>Note:</u> Excluding a 2 metres x 20 metres of The Parade footpath along the façade of the Union Hotel.



SVC-HB-PO-080-01 Alcohol Free Zones Policy Page 9 of 9

Attachment 2 - 2024.06.12 ECM_3047215_v7_DRAFT UPDATED Alcohol Free Zones Policy - SVC-HB-PO-080-01



Policy Title	Alcohol Free Zones
Policy Category	Public
Number & Version	SVC-HB-PO-080-01
Policy Owner	Growth and Activation and Development
Approval by	ТВА
Effective date	ТВА
Date for review	September 2021 June 2028

1. STRATEGIC PURPOSE

To identify the location and duration of alcohol free zones and alcohol prohibited Areas within the Snowy Valley's Council (Council).

2. POLICY STATEMENT

Alcohol Free Zones and Section 632A Prohibited Areas help deter inappropriate behaviour by drinkers in specified areas. Establishment of the zones and designated areas with proper signage allows Police and authorised Council Officers to initiate enforcement action as required.

3. DEFINITIONS

Alcohol Free Zone (AFZ) - alcohol may not be consumed by any person within the specified area.

Alcohol Prohibited Areas - under section 632A, Local Government Act 1993, alcohol may not be consumed by any person within the specified area.

Page 1 of 10

4. CONTENT

Alcohol Free Zones and Alcohol Prohibited Areas will apply in the following locations for the period 1 July, 2020 2024 to 01 July, 2024 30 June 2028.

Specified areas in Adelong, Batlow, Tumut and Tumbarumba.as detailed below

4.1 Adelong

- Tumut Street, between Wyndham Street and Travers Street; and Campbell Street between Tumut Street and Lockhart Street.
- Victoria Hill Road, near the Caravan Park, to include the public car park.

With the exclusion of the Section in front of the Adelong Hotel at specified times when alcohol is provided with meals in a dining environment.

4.2 Batlow

- Weemala Lookout (all of the Lookout area from the junction of the access road and carpark).
- Batlow Central Town area including the following roads Batlow Road from Pioneer Street to Selwyn Street inclusive, Selwyn Street from Batlow Road to Pioneer Street, and Pioneer Street from Batlow Road to New Hospital Access.

4.3 Tumut

- Tumut CBD Wynyard Street between Fitzroy and Capper Streets.
- Russell Street between Richmond and Merivale Streets.

<u>Note</u>: Does not apply to the section in front of the Woolpack and Star Hotels at specified times when alcohol is provided with meals in a dining environment.

- Elm Drive from the racing stables to the Tumut Racecourse parking area and boat launch inclusive.
- Kell's Lane at the Little River Bridge. This area is no longer a car park or access.

Alcohol Prohibition Zone

- Skate Park, Pump Track, Basketball Court and children's playground and associated car parks adjacent Fitzroy Street.
- Public land adjoining Little River Bridge.

Alcohol Free Zones will be re-declared for continuity in the existing locations as detailed below and apply in the following locations within Tumbarumba for the period 1 July 2020 2024 until 1 July 2024 30 June-2028 upon adoption of this policy and in replacement of resolution of Council OPS 17/20

Page 2 of 10

4.4 Tumbarumba

 The area bounded by The Parade and Winton Street between Selwyn and Bridge Street and Winton Street between Bridge and Fleet Street Tumbarumba.

<u>Note:</u> Excludes a 2 metres x 20 metres of The Parade footpath along the façade of the Union Hotel.

4 ASSOCIATED LEGISLATION

Local Government Act 1993 Section

Local Government Act 1993 Section 632A

Local Government Act 1993 Part 4 Sections 642-648

5 ASSOCIATED COUNCIL DOCUMENTS

Nil

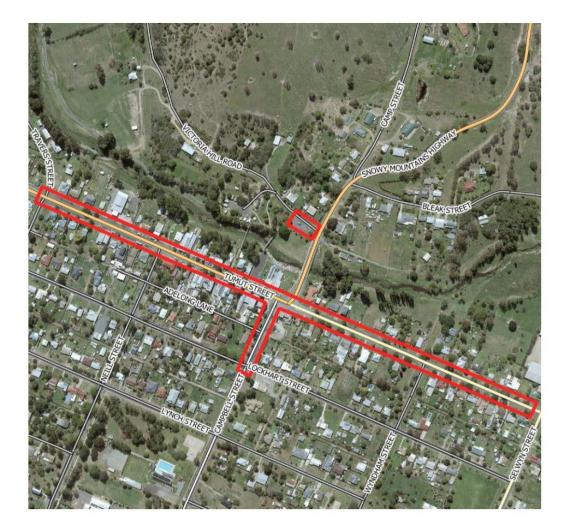
6 HISTORY

Date	Action	Name	Policy Number	Resolution Date	Resolution Number
	Superseded	Alcohol Free Zones Policy (Former Tumut Policy)	Reg.01 v1.6		
23/08/2018	Superceded	Declaration of Alcohol Free Zones - Tumbarumba		23/08/2018	M236/18
30/04/2020	For Public Exhibition	Alcohol Free Zones Policy	SVC-HB- PO-080-01	30/04/2020	OPS4/20
30/07/2020	Adopted by Council	Alcohol Free Zones Policy	SVC-HB- PO-080-01	30/07/2020	OPS17/20
20/06/2024	Draft for Adoption	Alcohol Free Zones Policy	SVC-HB- PO-080-01	TBA	TBA

SVC-HB-PO-080-01 Alcohol Free Zones Policy Page 3 of 10

Adelong

- Tumut Street, between Wyndham Street and Travers Street and Campbell Street between Tumut Street and Lockhart Street.
- Victoria Hill Road, near the Caravan Park, to include the public car park.

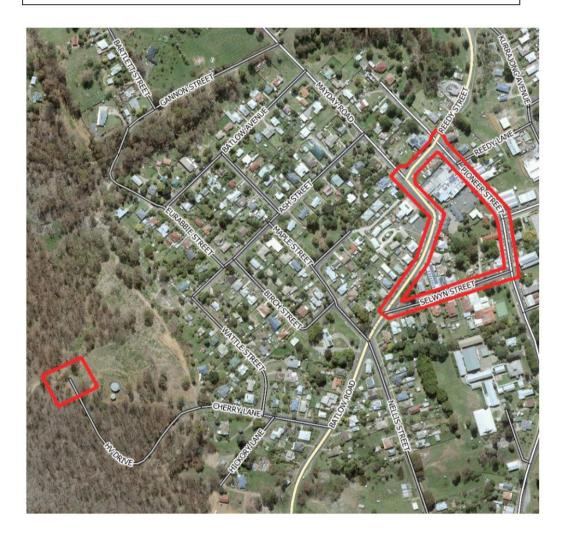


SVC-HB-PO-080-01 Alcohol Free Zones Policy Page 4 of 10

SVC-HB-PO-080-01 Alcohol Free Zones Policy Page 5 of 10

Batlow

- Weemala Lookout (all of the Lookout area from the junction of the access road and carpark).
 Batlow Central Town area including the following roads Batlow Road from Pioneer Street
- Battow Central Fown area including the following roads Battow Road from Ploheer Street to Selwyn Street inclusive, Selwyn Street from Batlow Road to Ploneer Street, and Ploneer Street from Batlow Road to New Hospital Access.



SVC-HB-PO-080-01 Alcohol Free Zones Policy Page 6 of 10

Tumut

Tumut CBD main streets - Wynyard Street between Fitzroy and Capper Streets.
 Russell Street between Richmond and Merivale Streets



SVC-HB-PO-080-01 Alcohol Free Zones Policy Page 7 of 10

Tumut

Elm Drive from the racing stables to the Racecourse parking area and boat launch inclusive



SVC-HB-PO-080-01 Alcohol Free Zones Policy Page 8 of 10

Tumut

Alcohol and behaviour prohibition zone - section 632

• Car Park, Skate Park, Pump Track, Basketball court and children's play area of Bull Paddock adjacent Fitzroy Street.



SVC-HB-PO-080-01 Alcohol Free Zones Policy Page 9 of 10

Appendix 6 – Tumbarumba

Alcohol Free Zone

The Parade and Winton Street between Selwyn and Bridge Street and Winton Street between Bridge and Fleet Street Tumbarumba. <u>Note:</u> Excluding a 2 metres x 20 metres of The Parade footpath along the façade of the Union Hotel.



SVC-HB-PO-080-01 Alcohol Free Zones Policy Page 10 of 10